ScrubaDub Car Wash

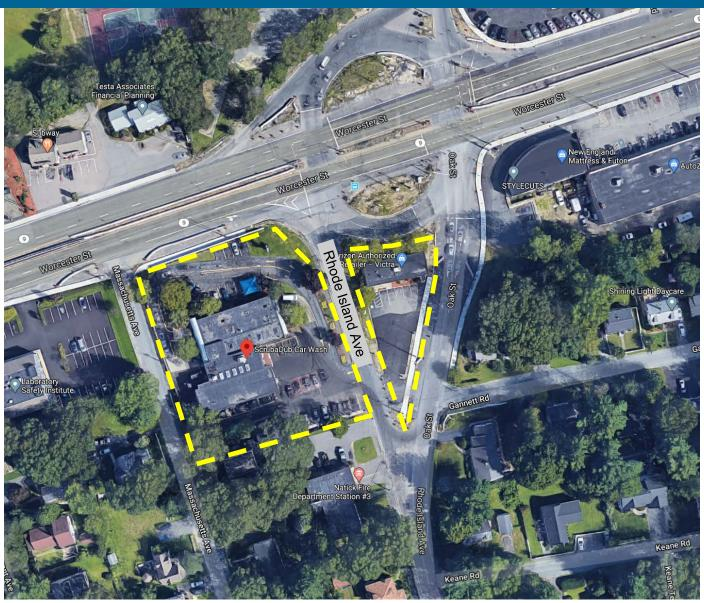
Conceptual Access and Circulation Improvements Natick, MA

Robert J. Michaud, P.E., Managing Principal January 20, 2022



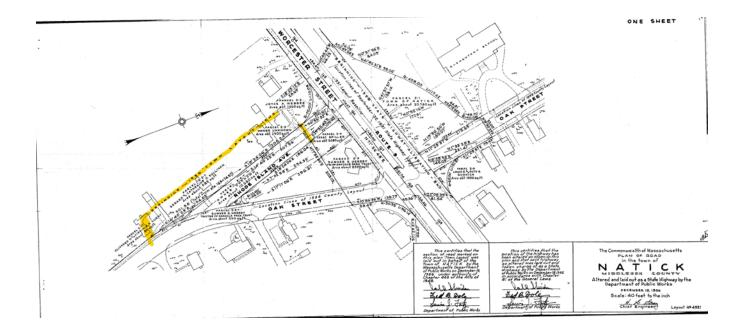


Rhode Island Ave Orientation (2016)



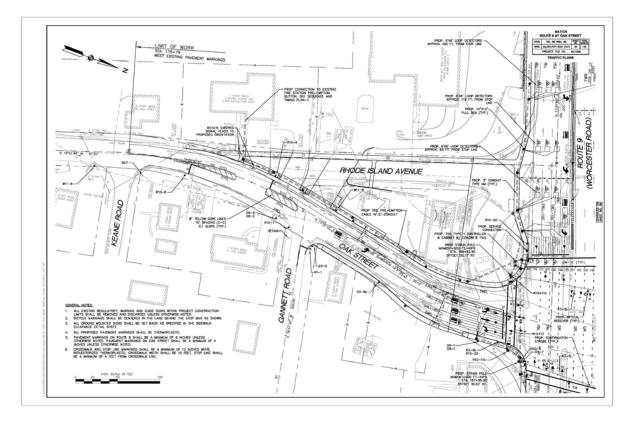


Rhode Island Town Layout

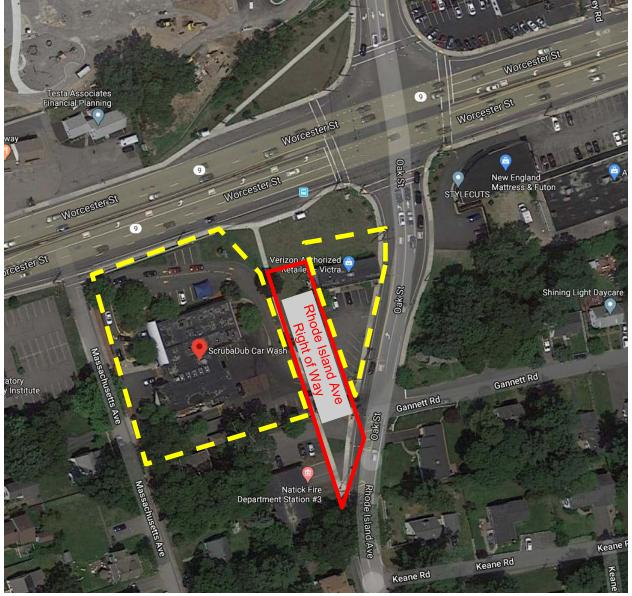


- 1956 Taking by Town, Fee Simple
- Parcel 2-4-T; Lot area 10,680 sf
- 1956 Highway Alteration Plan (above) defining property boundaries

MassDOT Route 9 Improvements

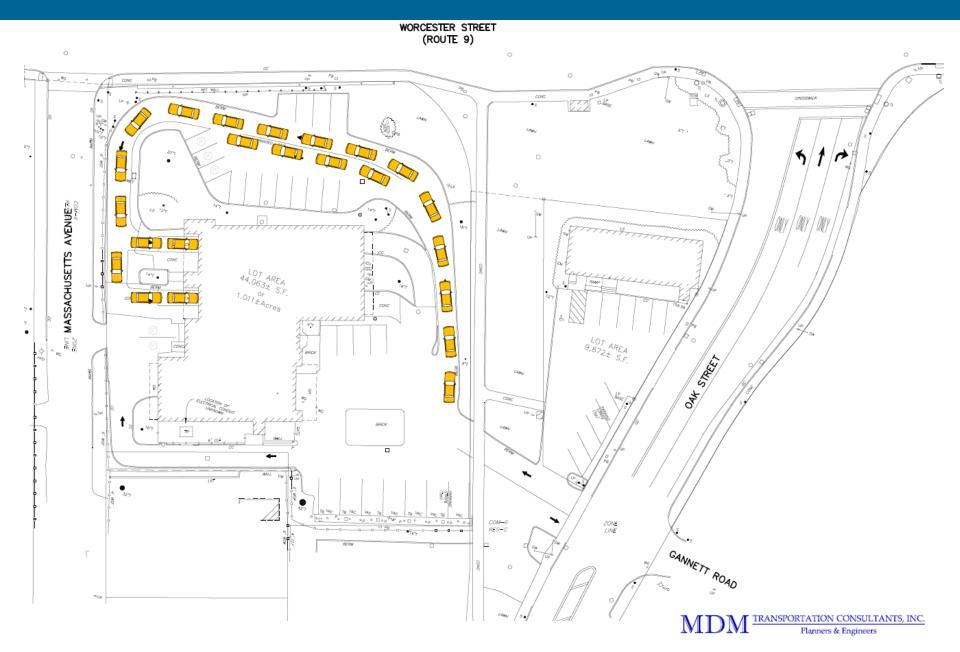


Current Intersection Layout (2020)

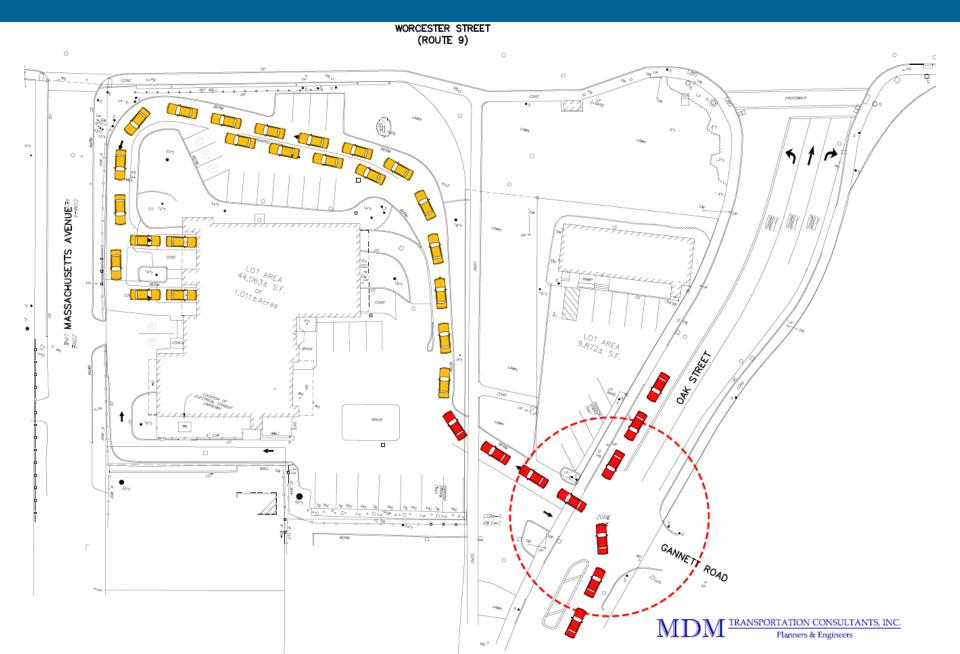




Existing Queue Capacity (23)



Peak Queue Impacts (20+ Days/Year)



Oak Street Queue Impacts





Oak Street Queue Impacts




MDM¹

Oak Street Queue Impacts






Peak Queue Video (Oak Street)



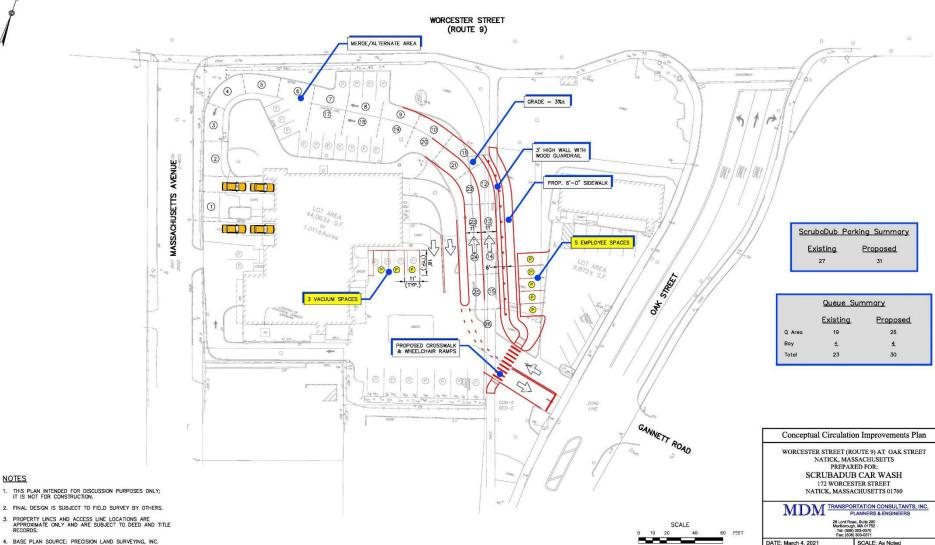


Peak Queue Video (On-Site)



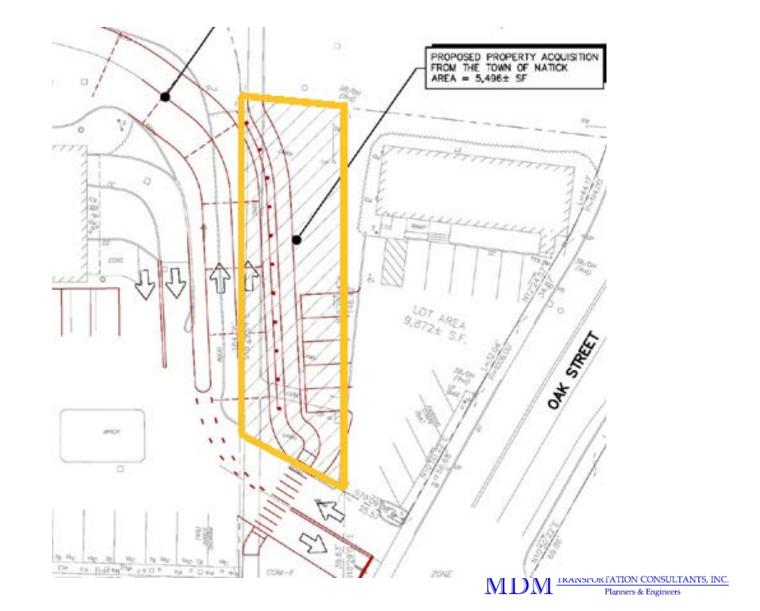


Conceptual Improvement Plan – Rhode Island Ave

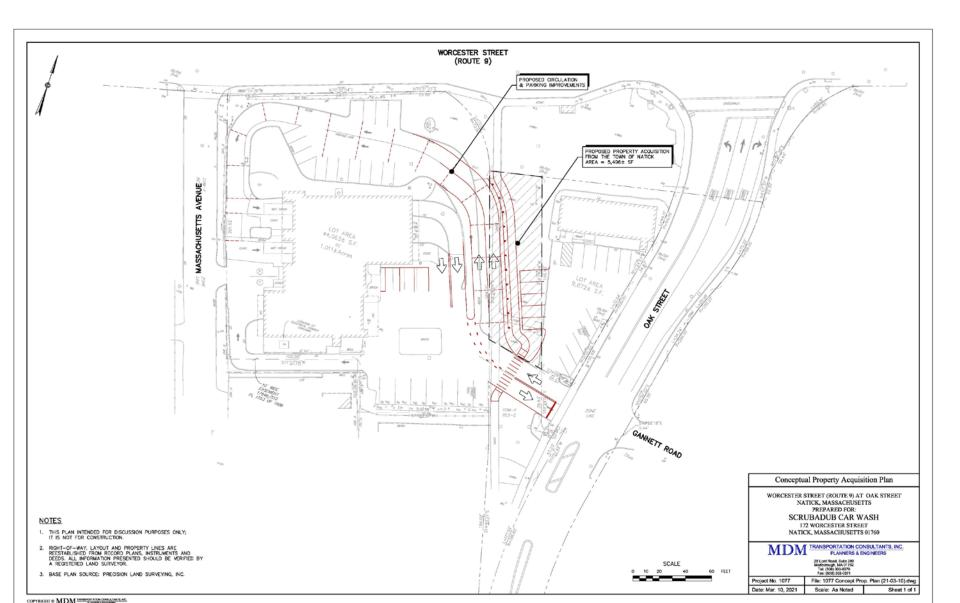


PROJECT No. 1077 File 1077 Concert Plan (2020.03.04) dwn Sheet 1 of 1

Requested Acquisition Area



Conceptual Improvement Plan – Rhode Island Ave



KEY FINDINGS

- Acquisition of Rhode Island Ave allows:
 - Increases on-site Q to 30-32 vehicles (a net increase of 7-9 vehicles)
 - Reduces/eliminates occurrence of Q impact to Oak Street and Route 9
 - Reduces/eliminates use of Police Detail at Oak Street